

The Digitize the Planet Online data platform for rules and regulations in protected areas

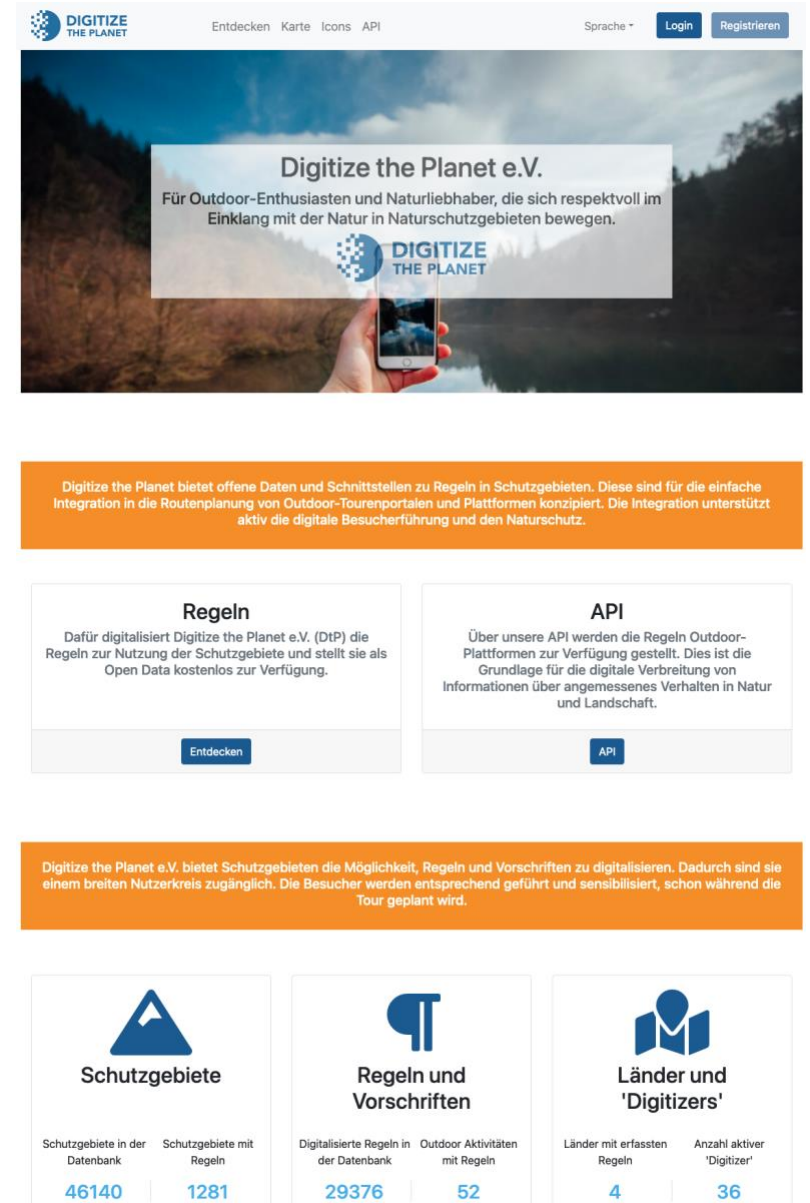
Explore DtP protected areas	3
The DtP map of protected areas	4
The DtP protected area page	5
The DtP Icons	7
The DtP API	8
Open API	8
API for registered users	9
The DtP Restricted Area	11
Registration and Login	11
Dashboard	12
Activate protected areas	13
Upload powers of attorney	14
Create regulations and laws	15
Manage protected areas	16
Edit protected areas	17
Create and edit rules for protected area	18
Contact	22



<https://digitizetheplanet.org/>

<https://content.digitizetheplanet.org>

The homepage of the Digitize the Planet (DtP) platform is available at <https://content.digitizetheplanet.org/>. The protected areas are managed in the background database. In addition to their geometries, various attributes, such as names, descriptions or protected area type, are stored in multiple languages. The regulations and laws associated with the protected areas and the rules derived from them are entered into the system by authenticated and verified users. These rules are recorded in the database in a structured manner and essentially describe bans and prohibitions for certain outdoor activities within the protected areas and certain categories of trails and areas, such as prohibitions on entering for a defined period of the year.



Digitize the Planet e.V.
Für Outdoor-Enthusiasten und Naturliebhaber, die sich respektvoll im Einklang mit der Natur in Naturschutzgebieten bewegen.

Digitize the Planet bietet offene Daten und Schnittstellen zu Regeln in Schutzgebieten. Diese sind für die einfache Integration in die Routenplanung von Outdoor-Tourenportalen und Plattformen konzipiert. Die Integration unterstützt aktiv die digitale Besucherführung und den Naturschutz.

Regeln
Dafür digitalisiert Digitize the Planet e.V. (DtP) die Regeln zur Nutzung der Schutzgebiete und stellt sie als Open Data kostenlos zur Verfügung.
[Entdecken](#)

API
Über unsere API werden die Regeln Outdoor-Plattformen zur Verfügung gestellt. Dies ist die Grundlage für die digitale Verbreitung von Informationen über angemessenes Verhalten in Natur und Landschaft.
[API](#)

Digitize the Planet e.V. bietet Schutzgebieten die Möglichkeit, Regeln und Vorschriften zu digitalisieren. Dadurch sind sie einem breiten Nutzerkreis zugänglich. Die Besucher werden entsprechend geführt und sensibilisiert, schon während die Tour geplant wird.


Schutzgebiete		Regeln und Vorschriften		Länder und 'Digitizers'	
Schutzgebiete in der Datenbank	Schutzgebiete mit Regeln	Digitalisierte Regeln in der Datenbank	Outdoor Aktivitäten mit Regeln	Länder mit erfassten Regeln	Anzahl aktiver 'Digitizer'
46140	1281	29376	52	4	36

On the homepage, this information is made freely available in a structured and searchable form. Via the menu item 'Explore' protected areas can be searched by free text and the search can be limited by further filters according to state and province. The filtered protected areas are displayed by simple small maps with the essential protected area information. The call of the detailed protected area page is done by the button 'show'.

[711]

The DtP map of protected areas

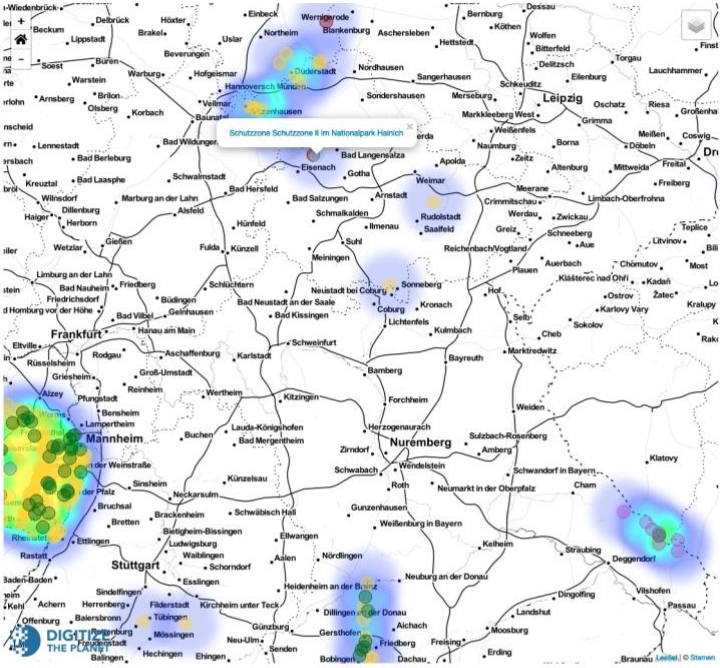
Via the menu item 'Map' the protected areas can be identified directly in an interactive map. The protected areas are represented by dots which, when clicked, open a pop-up window with a link to the protected area page.

DIGITIZE
THE PLANET

Entdecken Karte Icons API

Sprache ▼ [Login](#) [Registrieren](#)

Zeige Schutzgebiete und deren Regeln



Digitize the Planet e.V.
Kreuzbergstraße 30
10965 Berlin

Registereintrag

Eingetragen im Vereinsregister
Registriergericht: Amtsgericht
Charlottenburg
Registernummer VR 38160 B

Spendenkonto

IBAN: DE69430609671077406900
BIC: GENODEM33GLS
GLS Gemeinschaftsbank eG
Ihre Spende kann steuerlich geltend
gemacht werden

Impressum


Datenschutz

AGB's


© 2022 - Digitize the Planet e.V.

The DtP protected area page

The protected area page provides detailed information for a specific protected area. In the upper part of the page, the area is visualized in a map, indicating the source of the geometry. Next to the name of the area, its protected area category is displayed and as available the logo of the protected area. Derived information about the administrative units up to the counties in which the area is located is displayed as well as the area in square kilometers. If the area is registered in other international databases (namely OpenStreetMap, WIKIDATA, World Database on Protected Areas WDPA and outdooractive) and matched with the DtP database, the object identifiers of these databases are displayed and directly linked. Additionally, the homepage of the protected area as well as the responsible authority or organization for the protected area is referred to.

DIGITIZE
THE PLANET

Entdecken Karte Icons API

Sprache  [Login](#) [Registrieren](#)

Schutzzone II im Nationalpark Hainich, Schutzzone

Schutzzone II im Nationalpark Hainich

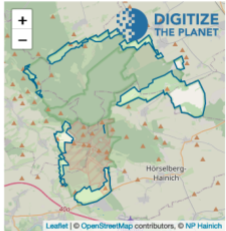
Schutzzone

within Hainich, Nationalpark

Germany [Thüringen](#) [Unstrut-Hainich-Kreis](#), [Wartburgkreis](#)

km²: 18,7648

DtP [3f5ab6fb-435c-4c60-b119-263a159c6ab1](#)



Gesetze und Verordnungen

[Thüringer Gesetz über den Nationalpark Hainich](#) [ThürNPHG](#)


[Verordnung zur Regelung des Betriebs von unbemannten Fluggeräten Nationalpark Hainich](#)

[Thüringer Verordnung über die Ausübung der Jagd im Nationalpark Hainich](#) [ThürJagdNPHVO](#)


Regeln und Vorschriften für Outdoor Aktivitäten


[Nationalpark Hainich](#)


Pflanzen sammeln




Pilze sammeln




01.Jul- 15.Nov




01.Jul- 15.Nov

Mineralien/Fossilien sammeln



Fotografieren/Filmen



Lärm (Tonbandgeräte, Abspielgeräte)

5

Rules collected from users are presented in text and imagery organized by activity and spatial scope (trails, paths, etc.). Additional rule descriptions such as temporal validity or weather conditions are also presented and described.

Der Naturpark Nagelluhkette ist ein Großschutzgebiet zwischen Allgäu und Bregenzerwald. Zu den Zielen des Naturparks zählt es, die wertvolle Kultur- und Landschaftscharaktere rund um die Nagelluhkette langfristig zu bewahren. Die landschaftliche Einzigartigkeit des Gebiets, die Vielfalt der Lebensräume und das große Artenreichtum sollen für künftige Generationen gesichert werden. Dafür setzen sich viele Menschen in den 15 Naturparkgemeinden ein: die Mitarbeiter des Naturparks, Ranger, Naturparkführer, die Bürgermeister der Mitgliedsgemeinden, der länderübergreifend besetzte Beirat und die Menschen vor Ort. Sie alle sind Teil des länderübergreifenden Naturpark- Netzwerks. Gemeinsam tragen sie dazu bei, die Region nachhaltig zu entwickeln – und damit die Lebensgrundlage der Menschen, Tiere und Pflanzen im Allgäu und im Bregenzerwald dauerhaft zu sichern.




Gottesackerwaende (© <https://nagelfluhkette.info/aktuelles/galerie>)

Gesetze und Verordnungen

Verordnung Wildschutzgebiet Ostertal Nagelfluhkette

Verordnung Wildschutzgebiet Schatthalde Nagelfluhkette

Verordnung Wildschutzgebiet Wildengrundalpe Nagelfluhkette Verordnung Wildschutzgebiet Wiesach Nagelfluhkette 

The DtP Icons

For the visual language, an icon set specially developed by DtP is used, which is also made available free of charge for further use.

DIGITIZE
THE PLANET

EntdeckenKarteIconsAPI

Sprache ▼

LoginRegistrieren

Digitize the Planet Icons

 Betreten des Gebietes	 Betreten abseits der Wege	 Pflanzen sammeln	 Pilze sammeln	 Mineralien/Fossilien sammeln	 Tiere füttern
 Fotografieren/Filmen	 Lärm (Tonbandgeräte, Abspielgeräte)	 Toilettengang	 Abfall entsorgen	 Hunde	 Hunde mit Leine
 Feuer	 Rauchen	 Bäume fällen oder verletzen	 Zelten	 Lagern/Biwakieren	 Camping (Fahrzeug/Anhänger)
 Wandern	 Radfahren	 Rennsportsport	 Mountainbiken	 E-Bikes/Pedelecs	 Klettern
 Eisklettern	 Base-Jumping	 Rodeln/Schlitten	 Schneeschuhwandern	 Skifahren	 Skilanglauf
 Skitouren	 Snowboarden	 Angeln	 Baden	 Baden von Tieren	 Canyoning
 Kanusport	 Kitesurfen	 Wellenreiten	 Windsurfen	 Stand-Up-Paddling	 Tauchen
 Wasserfahrzeuge (ohne Motor)	 Wasserfahrzeuge motorisiert	 Reiten	 Bespannte Fahrzeuge	 Kraftfahrzeug	 Ballonfahren
 Drohnen/Flugmodelle	 Panoramafüge	 Paraglider	 Segelflieger	 Ultraleichtflieger	
 	 	 	 	 	

7

The DtP API

Via our API, the rules and protected area information are made available in a structured way. They can thus be used directly by touring portals and other outdoor platforms, for example. This is the basis for the digital dissemination of information on appropriate behavior in nature and landscape. The API includes several free endpoints and those that require user registration. It is a REST API whose results are presented in a structured JSON format.

Open API

The following free endpoints are available in the API.

<https://content.digitizetheplanet.org/api/protectedarea/>

- List of all protected areas for which rules are recorded with the essential attributes about name, protected area category, the identifier (UUID) and identifiers to other databases.

<https://content.digitizetheplanet.org/api/protectedarea/{uuid}/>

- Detailed protected area information with all attributes and associated rules and regulations. The UUID corresponds to the identifier of the protected area in the DtP database.

<https://content.digitizetheplanet.org/api/protectedarearule/>

- List of all rules from the DtP database with reference to the protected area via the UUID identifier. Each rule is described by a unique ID, information about the user who created the rules and the rules themselves, described by activity, scope, period, weather conditions, etc. . Additionally included is a reference to the corresponding icons from the DtP Iconset.

<https://content.digitizetheplanet.org/api/protectedarearule/{id}/>

- Detailed information about a rule by its ID from the DtP database.

<https://content.digitizetheplanet.org/api/protectedareasearch/{query}>

- Search for protected areas using free text (query). The result is a list of all query results in the same structure as the protectedarea endpoint.

<https://content.digitizetheplanet.org/api/protectedareageojson/>

- Export of all protected areas with rules as a geometry dataset in projection EPSG:4326 in GeoJSON format with the essential attributes to name, protected area category, the identifier (UUID) and identifiers to other databases.

API for registered users

The following additional endpoints are available in the API for registered users.

<https://content.digitizetheplanet.org/api/protectedareacategory/>

- List of all protected area categories in the DtP database with unique ID and name.

<https://content.digitizetheplanet.org/api/protectedareacategory/{id}/>

- Information about protected area category with unique ID from DtP database.

<https://content.digitizetheplanet.org/api/activity/>

- List of all outdoor activities in DtP database with unique ID and name.

<https://content.digitizetheplanet.org/api/activity/{id}/>

- Information about outdoor activity with unique ID from DtP database.

<https://content.digitizetheplanet.org/api/activityplace/>

- List of all areas and trail references for outdoor activities in DtP database with unique ID and name.

<https://content.digitizetheplanet.org/api/activityplace/{id}/>

- Information on areas and trail reference with unique ID from DtP database.

<https://content.digitizetheplanet.org/api/activitycategory/>

- List of all categories of outdoor activities in the DtP database with unique ID and designation.

<https://content.digitizetheplanet.org/api/activitycategory/{id}/>

- Information about category of outdoor activities with unique ID from DtP database.

<https://content.digitizetheplanet.org/api/activitypermission/>

- List of all rule bids and bans in DtP database with unique ID and name.

<https://content.digitizetheplanet.org/api/activitypermission/{id}/>

- Information about rule bid/prohibition with unique ID from DtP database.

<https://content.digitizetheplanet.org/api/weathercondition/>

- List of all weather conditions in DtP database with unique ID and name.

<https://content.digitizetheplanet.org/api/weathercondition/{id}/>

- Information about weather condition with unique ID from DtP database.

<https://content.digitizetheplanet.org/api/season/>

- List of all seasons in DtP database with unique ID and name.

<https://content.digitizetheplanet.org/api/season/{id}/>

- Information about season with unique ID from DtP database.

<https://content.digitizetheplanet.org/api/daytime/>

- List of all seasons in DtP database with unique ID and name.

<https://content.digitizetheplanet.org/api/daytime/{id}/>

- Information about time of day with unique ID from DtP database.

<https://content.digitizetheplanet.org/api/legaldocument/>

- List of all regulations and laws in the DtP database with unique ID and name and reference identifiers to the protected areas concerned.

<https://content.digitizetheplanet.org/api/legaldocument/{id}/>

- Information on ordinances/laws in the DtP database with unique ID and name and reference identifiers to the protected areas concerned.

<https://content.digitizetheplanet.org/api/icon/>

- List of all icons in the DtP database with unique ID and name and reference identifiers to the activities concerned, rule command/prohibition, weather condition, time of day, season.

<https://content.digitizetheplanet.org/api/icon/{id}/>

- Information about icon in DtP database with unique ID and name and related identifiers to the activities concerned, rule bid/prohibition, weather condition, time of day, season.

https://content.digitizetheplanet.org/api/protectedareabywdpa/{wdpa_id}/

- Detailed protected area information with all attributes and related rules and regulations. The wdpa_id corresponds to the identifier of the protected area in the World Database on Protected Areas database <https://www.protectedplanet.net>.

https://content.digitizetheplanet.org/api/protectedareabyosm/{osm_id}/

- Detailed protected area information with all attributes and associated rules and regulations. The wdpa_id corresponds to the identifier of the protected area in the OpenStreetMap database <https://www.openstreetmap.org>.

<https://content.digitizetheplanet.org/api/protectedareaexport/>

- Export of all protected areas with rules in CSV format with the main attributes about name, protected area category, the identifier (UUID) and identifiers to other databases.

<https://content.digitizetheplanet.org/api/protectedareastagingexport/>

- Export of all protected areas from the DtP database in CSV format with the main attributes of name, protected area category, the identifier (UUID) and identifiers to other databases.

<https://content.digitizetheplanet.org/api/protectedareabydate/{datestring}/>

- List of all protected areas for which rules are recorded, recorded or modified after the defined date ('datestring' in the format YYYYMMDD) with the essential attributes to name, protected area category, the identifier (UUID) and identifiers to other databases.

<https://content.digitizetheplanet.org/api/protectedareabyruledate/{datestring}/>

- List of all rules from the DtP database that have been entered or modified after the defined date ('datestring' in the format YYYYMMDD), with reference to the protected area via the UUID identifier. Each rule is described by a unique ID, information about the user who created the rules and the rules themselves,

described by activity, scope, period, weather conditions, etc. . Additionally included is a reference to the corresponding icons from the DtP Iconset.

https://content.digitizetheplanet.org/api/protectedareabyoutdooractive/{outdooractive_id}/

- Detailed protected area information with all attributes and associated rules and regulations. The outdooractive_id corresponds to the identifier of the protected area in the outdooractive database <https://www.outdooractive.com/>.

The DtP Restricted Area

Registration and Login


For creating and editing rules for protected areas a registration at DtP is necessary <https://content.digitizetheplanet.org/dtpauth/register/>. For this purpose the registration form has to be selected and the terms and conditions have to be accepted. Additionally, you must define if you want to use the DtP platform for data input or as a pure API user. If the password has been forgotten, a new password can be created at https://content.digitizetheplanet.org/dtpauth/password_reset/ using the registered e-mail address.


User management

Registered users can edit their profile at any time at <https://content.digitizetheplanet.org/dtpauth/edit/>. The user password can be changed at https://content.digitizetheplanet.org/dtpauth/password_change/.

 DIGITIZE
THE PLANET

Entdecken Karte Icons API

Sprache  [Login](#) [Registrieren](#)

 DIGITIZE
THE PLANET

Registrieren

Email Adresse*

Vorname*

Nachname*

Password*

Repeat Password*

Organisation*

Abteilung

Webseite*

Strasse, Hausnummer*

Adresszusatz

Postleitzahl*

Stadt*

Land*

Bundesland

☒ DIGITIZER Status erhalten
Bitte auswählen, wenn Sie als "Digitizer" Regeln für Ihre Schutzgebiete eintragen möchten.

☐ HARVESTER Status erhalten
Bitte auswählen, wenn Sie als "Harvester" Regeln über unsere API abrufen möchten.

☐ Ja, ich habe die Allgemeinen Geschäftsbedingungen (AGBs) und Datenschutzinformationen gelesen und akzeptiere diese. Ich bestätige weiterhin, dass ich als DIGITIZER der bevollmächtigte Vertreter der von mir bearbeiteten Schutzgebiete bin und somit die Berechtigung habe, Regeln und Verordnungen für diese bei Digitize the Planet e.V. zu digitalisieren und zu bearbeiten. *

Submit

Digitize the Planet e.V.
Kreuzbergstraße 30
10965 Berlin

Registereintrag
Eingetragen im Vereinsregister
Registergericht: Amtsgericht
Charlottenburg
Registernummer VR 38160 B

Spendenkonto
IBAN: DE89430609671077406900
BIC: OENODEM333
GLS Gemeinschaftsbank eG
Ihre Spende kann steuerlich geltend
gemacht werden

[Impressum](#)

[Datenschutz](#)

[AGB's](#)

 [in](#)

© 2022 - Digitize the Planet e.V.

Dashboard

Protected areas & rules and regulations

In the dashboard, a user gets an overview and direct access to the activated protected areas for which rules may be recorded. It is shown how many activated protected areas already have rules and how many rules are being created. The 'Manage Protected Areas' button gives direct access to the management of the activated protected areas.

Laws and regulations

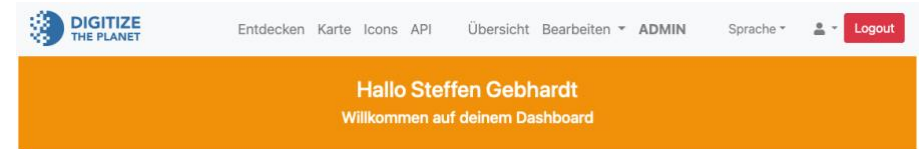
The number of already registered laws and regulations and how many of the activated protected areas are described with them is displayed. The 'Manage legal texts' button provides direct access to the management of legal texts.

Powers of attorney

The number of already registered powers of attorney and how many of the protected areas can be edited by the user is displayed. By clicking the 'Manage authorizations' button, you will have direct access to the administration of the legal texts.

API Access

Users who are registered as API users and for whom we have generated an API token can find their token here as well as an exemplary API call.



API Access

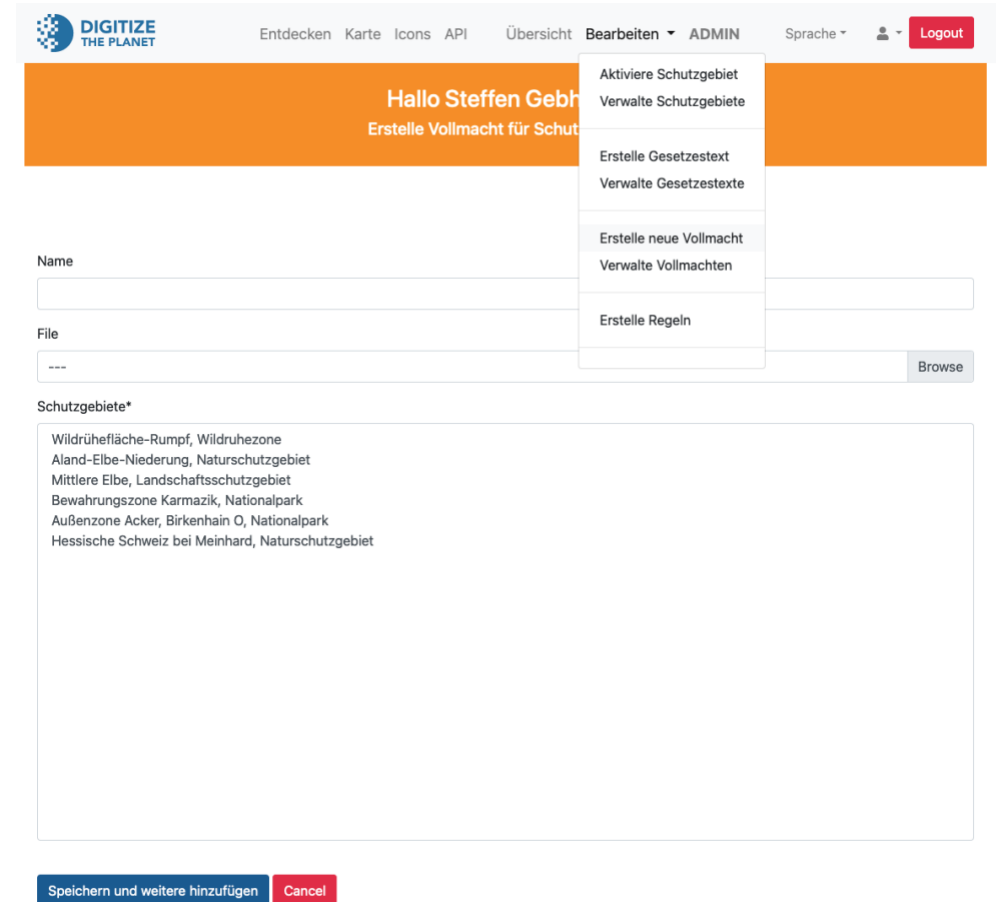


In the administration of the user protected areas one has the possibility to activate protected areas for editing for the first time. This is necessary to assign the user to one or more protected areas. Similar to the public area, protected areas can be searched by free text and the search can be limited by further filters according to state and province. All areas recorded in the DtP database are searched. The filtered protected areas are displayed by simple small maps with the essential protected area information. The request to edit the protected area is made by clicking the 'Request activation' button. The protected area will then automatically appear on the page for managing the activated protected areas with status 'pending'. The request will be processed by the Digitize the Planet staff and the status will be set from 'approved' upon successful review. From this point on, the protected area can be edited by the user and rules can be created.

13

Upload powers of attorney

Verified users for rule input and editing of protected areas are employees of the protected area administrations. However, they can also be authorized external users. For this, they need a written authorization from the respective protected area administration or authority. This can be uploaded in the DtP platform and assigned to the corresponding protected areas. This step is necessary for external users to enable the activation of the protected areas to the user by the Digitize the Planet staff.



The screenshot shows the Digitize the Planet web application interface. The top navigation bar includes the logo, a list of links (Entdecken, Karte, Icons, API, Übersicht), and user controls (Sprache, a user icon, and a Logout button). The main header area displays the user's name 'Halo Steffen Gebh' and the title 'Erstelle Vollmacht für Schutzgebiete'. A dropdown menu is open, showing options: 'Aktiviere Schutzgebiet', 'Verwalte Schutzgebiete', 'Erstelle Gesetzestext', 'Verwalte Gesetzestexte', 'Erstelle neue Vollmacht', 'Verwalte Vollmachten', and 'Erstelle Regeln'. Below the header, there are input fields for 'Name' and 'File', followed by a 'Browse' button. The 'Schutzgebiete*' section contains a list of protected areas: 'Wildruhefläche-Rumpf, Wildruhezone', 'Aland-Elbe-Niederung, Naturschutzgebiet', 'Mittlere Elbe, Landschaftsschutzgebiet', 'Bewahrungszone Karmazik, Nationalpark', 'Außenzone Acker, Birkenhain O, Nationalpark', and 'Hessische Schweiz bei Meinhard, Naturschutzgebiet'. At the bottom, there are two buttons: 'Speichern und weitere hinzufügen' and 'Cancel'.

Create regulations and laws

The applicable regulations and laws for one or more activated protected areas can be created by the user. For each law or regulation, an additional link to an external Internet address can be defined and digital copies, preferably in PDF format, can be uploaded. The documents assigned to the protected area then automatically appear on the public protected area page and are also played out via the API.

The screenshot shows the 'Digitize The Planet' admin interface. The top navigation bar includes 'Entdecken', 'Karte', 'Icons', 'API', 'Übersicht', 'Bearbeiten', 'ADMIN', 'Sprache', and a 'Logout' button. The main header area displays 'Hallo Steffen Gebh' and 'Verwalte Gesetze und Verordnungen'. A dropdown menu is open, showing options: 'Aktiviere Schutzgebiet', 'Verwalte Schutzgebiete', 'Erstelle Gesetzestext', 'Verwalte Gesetzestexte', 'Erstelle neue Vollmacht', 'Verwalte Vollmachten', and 'Erstelle Regeln'. Below the menu, there is a search bar with a 'Filter' button. Two entries are listed: 'Verordnung Rumpf' with a 'None' status and a link to 'Wildruhefläche-Rumpf; Mittlere Elbe', and 'Tiroler Jagdgesetz 2004' with a link to 'legaldocs/Tiroler_Jagdgesetz_Paragraph_45-46_Wildruheflaechen-Wildfuetterung.pdf'. At the bottom, there is a button labeled 'Erstelle Gesetzestext'.

The screenshot shows the 'Digitize The Planet' admin interface for creating a new law or regulation. The top navigation bar is the same as the previous screenshot. The main header area displays 'Hallo Steffen Gebh' and 'Erstelle Gesetz oder Verordnung für'. A dropdown menu is open, showing options: 'Aktiviere Schutzgebiet', 'Verwalte Schutzgebiete', 'Erstelle Gesetzestext', 'Verwalte Gesetzestexte', 'Erstelle neue Vollmacht', 'Verwalte Vollmachten', and 'Erstelle Regeln'. Below the menu, there is a form with the following fields: 'Name [en]*', 'Kurzname [en]', 'Dokument Typ [en]', 'Name [de]', 'Kurzname [de]', 'Dokument Typ [de]', 'Name [sl]', 'Kurzname [sl]', 'Dokument Typ [sl]', 'Autor', 'Code', 'Code number', 'Law number', 'Date enacted' (format: TT.MM.JJJJ), 'Url', and 'File' (with a 'Browse' button). Below the form, there is a section labeled 'Schutzgebiete*' with a text area containing 'Wildruhefläche-Rumpf, Wildruhezone'. At the bottom, there are two buttons: 'Speichern und weitere hinzufügen' and 'Cancel'.

Manage protected areas


On the page for the administration of protected areas, the user receives an overview of all requested protected areas and their status (pending, approved or declined). For approved protected areas, the 'Protected area' button gives direct access to editing the protected area. The 'Rules' button takes the user directly to the page for editing and creating rules for the protected area.

The screenshot shows the 'Manage protected areas' interface. At the top, the 'DIGITIZE THE PLANET' logo is on the left, and navigation links 'Entdecken', 'Karte', 'Icons', 'API', 'Übersicht', 'Bearbeiten', 'ADMIN', 'Sprache', and a 'Logout' button are on the right. Below the navigation bar, an orange header displays 'Hallo Steffen Gebhardt' and 'Verwalte Schutzgebiete'. A blue bar with 'Aktiviere Schutzgebiet' is below the header. A search bar with a magnifying glass icon and the text 'Filter' is next. The main area contains a list of protected areas, each with a name, type, status icon, and buttons for 'Schutzgebiet' and 'Regeln'. The areas are: 'Außenzone Acker, Birkenhain O' (Nationalpark, pending), 'Bewahrungszone Karmazik' (Nationalpark, pending), 'Hessische Schweiz bei Meinhard' (Naturschutzgebiet, declined), 'Aland-Elbe-Niederung' (Naturschutzgebiet, pending), 'Mittlere Elbe' (Landschaftsschutzgebiet, approved), and 'Wildrühflähe-Rumpf' (Wildruhezzone, approved). A blue bar with 'Aktiviere Schutzgebiet' is at the bottom.

Name	Typ	Status	Schutzgebiet	Regeln
Außenzone Acker, Birkenhain O	Nationalpark	pending		
Bewahrungszone Karmazik	Nationalpark	pending		
Hessische Schweiz bei Meinhard	Naturschutzgebiet	declined		
Aland-Elbe-Niederung	Naturschutzgebiet	pending		
Mittlere Elbe	Landschaftsschutzgebiet	approved	Schutzgebiet	Regeln
Wildrühflähe-Rumpf	Wildruhezzone	approved	Schutzgebiet	Regeln

Edit protected areas

The form for editing a protected area allows a verified user to create or change subject attributes for a protected area. In addition, short summaries and detailed descriptions of the protected area can be entered. A link to the homepage of the protected area can be defined and a logo of the protected area can be created. Furthermore, a representative photo and corresponding image description and copyright information can be created.




EntdeckenKarteIconsAPIÜbersichtBearbeitenADMINSpracheLogout

Schutzgebiet Name [en]*	Schutzgebiet Name [de]	Schutzgebiet Name [sl]	
<input type="text" value="Wildruhefläche-Rumpf"/>	<input type="text" value="Wildruhefläche-Rumpf"/>	<input type="text"/>	
Protectedareacategory			
<input type="text" value="Wildruhezone"/>			
Schutzgebietstyp [en]*	Schutzgebietstyp [de]	Schutzgebietstyp [sl]	
<input type="text" value="Wildlife Protection Zone"/>	<input type="text" value="Wildruhefläche"/>	<input type="text"/>	
Innerhalb Schutzgebiet		IUCN Category	
<input type="text" value="-----"/>		<input type="text"/>	
Wdpa id	Osm id	Wikidata id	Orig id
<input type="text"/>	<input type="text"/>	<input type="text"/>	<input type="text"/>
Kurzzusammenfassung [en]		Kurzzusammenfassung [de]	
<input type="text"/>		<input type="text"/>	
Kurzzusammenfassung [sl]			
<input type="text"/>			
Zusammenfassung [en]		Zusammenfassung [de]	
<input type="text"/>		<input type="text"/>	
Zusammenfassung [sl]			
<input type="text"/>			
Url	Logo		
<input type="text"/>	<input type="text" value="---"/> <input type="button" value="Browse"/>		
Picture	Bild Copyright Information		
<input type="text" value="---"/> <input type="button" value="Browse"/>	<input type="text"/>		
Bildunterschrift [en]	Bildunterschrift [de]		
<input type="text"/>	<input type="text"/>		
Bildunterschrift [sl]	<input type="text"/>		

Create and edit rules for protected area

Manage rules

On the page for editing and creating rules for the protected area all created rules are listed. The Edit icon behind the rule allows you to edit the rule and make changes in the corresponding form. The trash icon behind the rule deletes it irrevocably.

DIGITIZE
THE PLANET

EntdeckenKarteIconsAPIÜbersichtBearbeitenADMINSpracheLogout

Hallo Steffen Gebhardt
Verwalte Regeln für Schutzgebiete

Erstelle Regel

Filter-Activity

Wildruhezone Wildrühflähe-Rumpf

Kopiere Regelnanzeigen

Schneeschuhwandern - Schneeaktivitäten

verbotenGesamte Fläche des Gebietes16.Nov- 15.Mai

updated: 26. Januar 2022 11:34 by: Klaus Pietersteiner

Wandern - Laufaktivitäten

erlaubtAusgewiesene Wege/Plätze16.Nov- 15.Mai

updated: 26. Januar 2022 11:34 by: Klaus Pietersteiner

Wandern - Laufaktivitäten

erlaubtÖffentlich gewidmete Straßen/Plätze16.Nov- 15.Mai

updated: 26. Januar 2022 11:34 by: Klaus Pietersteiner

Wandern - Laufaktivitäten


verbotenGesamte Fläche des Gebietes16.Nov- 15.Mai

updated: 26. Januar 2022 11:34 by: Klaus Pietersteiner

Erstelle Regel

Create single rule

A single rule for a protected area can be created using the page for editing and creating rules for the protected area. The necessary specifications for the rule should be made in the corresponding form.

EntdeckenKarteIconsAPIÜbersichtBearbeitenADMINSpracheLogout

Hallo Steffen Gebhardt
Erstelle Regel für Schutzgebiet

Schutzgebiet*

Aktivität*

Aktivität Ort*

Erlaubnis*

✓-----
erlaubt
verboten
nur mit behördlicher Erlaubnis erlaubt
nur mit Grundbesitzererlaubnis erlaubt
nicht empfohlen

Wetterbedingung

Mindestwegl

Saison Start

TT.MM.JJJJ

Saison Ende

TT.MM.JJJJ

Jährlich wiederholend?

Unbekannt

Saison

Tageszeit Start

--:--

Tageszeit Ende

--:--

Tageszeit

Gesetz Verordnung

Paragraph

Absatz

Satz

Kommentar / Sonderregelung [en]

Kommentar / Sonderregelung [de]

Kommentar / Sonderregelung [sl]

Speichern

Cancel

Multiple rules can be created in one go via 'Create rules' in the main menu. In the form, all protected areas activated for the user are listed and can be selected via multiple selection. Also, all laws and regulations created for the protected area. In the middle column, all activities are listed and assigned to their category in the tree structure. One or more activities can thus be selected. In the right column, the path and area categories valid for the multiple rules are to be selected. Optionally, weather conditions, times of day and season can be selected. Temporary validity of the rules can be defined via the date fields. Also, any time of day restriction via defined times. In addition, a comment can be entered, which is then assigned to each rule. Finally, the permission category is to be selected. By saving the form, all individual rules are created according to the form selections and a summary is displayed. This shows which rules were created and which could not be created if they either already exist in the database or violate the integrity of the database.

Entdecken
Karte
Icons
API
Übersicht
Bearbeiten
ADMIN
Sprache
Logout

Hallo Steffen Gebhardt

Erstelle Regeln für deine Schutzgebiete

Wähle alle Schutzgebiete, für welche die Regeln gelten

Suche

- Wildruhezone
- Wildrühfläche-Rumpf

Wähle die Rechtsgrundlage, die die Regeln definiert

- Verordnung Rumpf
- Tiroler Jagdgesetz 2004

Wähle alle Aktivitäten, welche reguliert werden

Suche

- Generelles Verhalten
 - Betretten des Gebietes
 - Betretten abseits der Wege
 - Pflanzen sammeln
 - Pilze sammeln
 - Mineralien/Fossilien sammeln
 - Tiere füttern
 - Fotografieren/Filmen
 - Lärm (Tonbandgeräte, Abspielgeräte)
 - Toilettengang
 - Abfall entsorgen
 - Hunde
 - Hunde mit Leine
 - Feuer
 - Rauchen
 - Bäume fällen oder verletzen
- Aufenthaltsaktivitäten
 - Zeiten
 - Lagern/Biwakieren
 - Camping (Fahrzeug/Anhänger)
- Laufaktivitäten
- Radsportaktivitäten
- Bergaktivitäten
- Schneeeaktivitäten
- Wasseraktivitäten
- Reitaktivitäten
- Motorisierte Aktivitäten
- Luftaktivitäten

Wähle alle Platz- und Wegekategorien, für welche die Regeln gelten

- Gesamte Fläche des Gebietes
- Öffentlich gewidmete Straßen/Plätze
- Ausgewiesene Wege/Plätze
- Unbefestigte Land- und Forstwirtschaftliche Wege
- Pfade

Wähle Wetterbedingungen, für welche die Regeln gelten

- Schnee
- Eis
- Regen
- Nässe
- Nebel
- Sonne
- Trockenheit
- Sturm

Wähle bestimmte Jahreszeiten, für welche die Regeln gelten

- Frühling
- Sommer
- Herbst
- Winter
- ganzjährig

Definiere einen spezifischen Datusszeitraum, für welchen die Regeln gelten

Saison Start

TT . MM . JJJJ

Saison Ende

TT . MM . JJJJ

☐ Jährlich wiederholend?

Definiere bestimmte Tageszeiten, für welche die Regeln gelten

- Tag
- Nacht
- Dämmerung

Definiere spezifischen Tageszeitraum, für welchen die Regeln gelten

Tageszeit Start

Tageszeit Ende

Kommentar / Sonderregelung

WÄHLE DIE ERLAUBISKATEGORIE FÜR DIE REGELN


- ☐ ERLAUBT
- ☒ VERBOTEN
- ☐ NUR MIT BEHÖRDLICHER ERLAUBNIS ERLAUBT
- ☐ NUR MIT GRUNDBESITZERERLAUBNIS ERLAUBT
- ☐ NICHT EMPFOHLEN

Speichern

Cancel

Copy rules

On the page for managing the rules for a protected area, the rules for the current protected area can be transferred to other activated protected areas. This is possible via the 'Copy rules' button. In the corresponding form all rules are listed and preselected. The rules that are to be copied must be selected. Also, the regulations and laws. All other activated protected areas of the user are listed in the form and the areas to which the rules are to be transferred are to be selected. By saving the form, all individual rules are created according to the form selections and a summary is displayed. This shows which rules were created and which could not be created if they either already exist in the database or violate the integrity of the database.

EntdeckenKarteIconsAPIÜbersichtBearbeitenADMINSpracheLogout

Hallo Steffen Gebhardt
Kopiere die Regeln eines Schutzgebietes in andere Schutzgebiete

Kopiere Regeln von
Wildruhefläche-Rumpf, Wildruhezone

Regeln
Wähle die zu kopierenden Regeln

☒ Alle auswählen

<input checked="" type="checkbox"/> Wandern	Gesamte Fläche des Gebietes	verboten	16.Nov- 15.Mai
<input checked="" type="checkbox"/> Wandern	Öffentlich gewidmete Straßen/Plätze	erlaubt	16.Nov- 15.Mai
<input checked="" type="checkbox"/> Wandern	Ausgewiesene Wege/Plätze	erlaubt	16.Nov- 15.Mai
<input checked="" type="checkbox"/> Schneeschuhwandern	Gesamte Fläche des Gebietes	verboten	16.Nov- 15.Mai

Gesetze und Verordnungen
Wähle die zu kopierenden Gesetzestexte

☒ Alle auswählen

☒ Verordnung Rumpf

☒ Tiroler Jagdgesetz 2004

Schutzgebiete
Wähle die zu Schutzgebiete, in welche die Regeln und Gesetzestexte kopiert werden sollen

☒ Alle auswählen

☒ Mittlere Elbe, Landschaftsschutzgebiet

Speichern

Cancel

Contact



Jasmine Holfeld

Communication

jasmine.holfeld@digitizetheplanet.org



Sebastian Sarx

Project Management

sebastian.sarx@digitizetheplanet.org



Dr. Steffen Gebhardt

Data and Technology

steffen.gebhardt@digitizetheplanet.org



DIGITIZE THE PLANET

<https://digitizetheplanet.org/>

<https://content.digitizetheplanet.org>